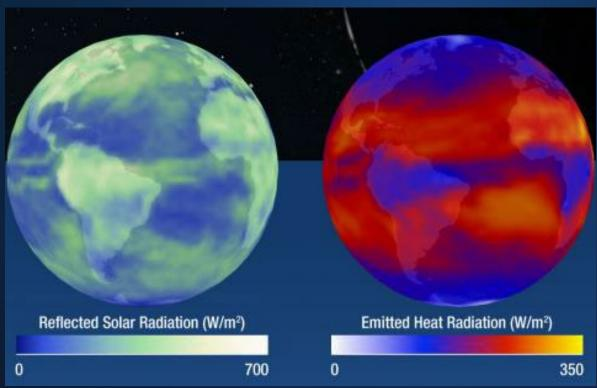

RADIOMETRY FOR CLIMATE METROLOGY

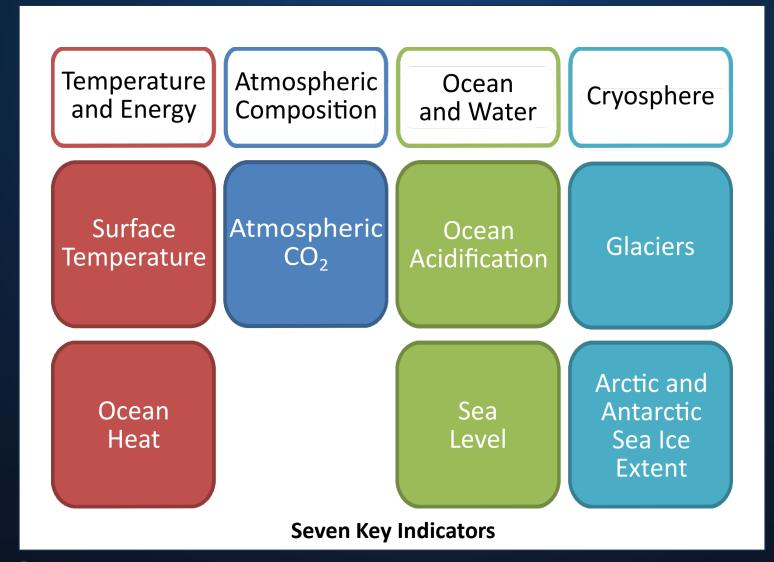


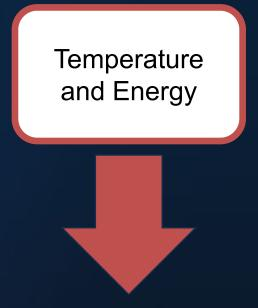
Credit: NASA/Goddard Space Flight Center Scientific Visualization Studio



Credit: Chris Yung, NIST

World Meterological Organization Global Climate Indicators



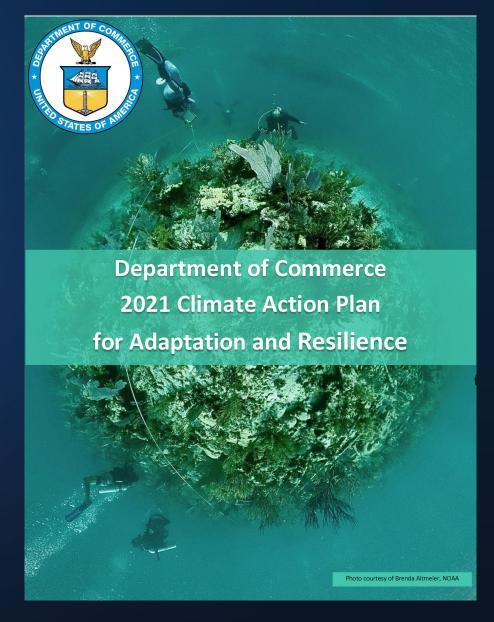


Earth Radiation
Budget

55 Essential Climate Variables

Policymakers depend upon "reliable and timely climate information" to make critical decisions, balance economic risk and opportunity, and support growth in a substantial portion of the US gross domestic product.

[DOC Climate Action Plan for Adaptation and Resilience 2021]



https://www.sustainability.gov/pdfs/doc-2021-cap.pdf

Earth Radiation Budget (Earth Energy Imbalance)

Shortwave_{outgoing} $\approx 100 \text{ W/m}^2$ Longwave_{outgoing} $\approx 240 \text{ W/m}^2$

Total Solar Irradiance (TSI) $\approx 1360 \text{ W/m}^2$ Incoming Solar Irradiance = TSI/4 $\approx 340 \text{ W/m}^2$



EEI = TSI/4 - (SW+LW)_{outgoing}

From 2006 to 2020, EEI increased at a rate of

 $0.76 \pm 0.20 \text{ W/m}^2.*$


*von Schuckmann, K. et al, Earth Syst. Sci. Data 15, 1675-1709, https://doi.org/10.5194/essd-15-1675-2023, 2023

Microfabricated Broadband Radiometers


2017




Credit: Nathan Tomlin, NIST cryogenic fiber optic radiometer (NIST-on-a-CHIP)



Credit: Nathan Tomlin, NIST
Compact Spectral
Irradiance Monitor (Solar)
2019-2022

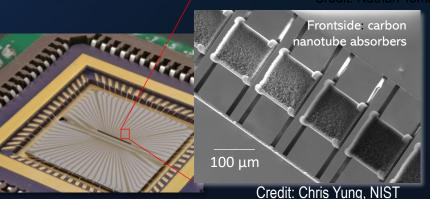


Credit: Nathan Tomlin, NIST
Compact Total Irradiance
Monitor (Solar), 2022 - 2023









Microbolometer Array for Far-Infrared
Imaging (Earth Cloud Radiance)

The TSIS-1 Hybrid Solar Reference Spectrum

O. M. Coddington¹, E. C. Richard¹, D. Harber¹, P. Pilewskie^{1,2}, T. N. Woods¹, K. Chance³, X. Liu³, and K. Sun^{4,5}

¹Laboratory for Atmospheric and Space Physics, University of Colorado Boulder, Boulder, CO, USA, ²Department for Atmospheric and Oceanic Science, University of Colorado Boulder, Boulder, CO, USA, ³Harvard-Smithsonian Center for Astrophysics, Cambridge, MA, USA, ⁴Department of Civil, Structural and Environmental Engineering, University at Buffalo, NY, USA, ⁵Research and Education in ENergy, Environment and Water (RENEW) Institute, University at Buffalo, Buffalo, NY, USA

Abstract We present a new solar irradiance reference spectrum representative of solar minimum conditions between solar cycles 24 and 25. The Total and Spectral Solar Irradiance Sensor-1 (TSIS-1) Hybrid Solar Reference Spectrum (HSRS) is developed by applying a modified spectral ratio method to normalize very high spectral resolution solar line data to the absolute irradiance scale of the TSIS-1 Spectral Irradiance Monitor (SIM) and the CubeSat Compact SIM (CSIM). The kigh spectral resolution solar line data are the Air Force Geophysical Laboratory ultraviolet solar irradiance balloon observations, the ground-based Quality Assurance of Spectral Ultraviolet Measurements In Europe Fourier transform spectrometer solar irradiance observations, the Kitt Peak National Observatory solar transmittance atlas.


at 0.01 to ~0.001 April 27, 2022 wavelengths outs

and the semi-emi home | cu careers | news | lasp's hybrid solar reference spectrum named new international standard for climate research at 0.01 to ~0.001 | April 27 2022

LASP's Hybrid Solar Reference Spectrum named new international standard for climate research

https://agupubs.onlinelibrary.wiley.com/doi/10.1029/2020GL091709

https://lasp.colorado.edu/2022/04/20/lasps-hybrid-solar-reference-spectrum-named-new-international-standard-for-climate-research/





SI-traceability for Global Climate Metrology

2009

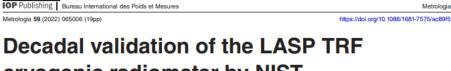
2023

Comparison of the Total Solar Irradiance
Radiometer Facility Cryogenic
Radiometer against the NIST Primary
Optical Watt Radiometer
CalCon 2009

https://www.nist.gov/programs-projects/primary-optical-watt-radiometer-powr



NIST Primary optical watt radiometer (POWR)



cryogenic radiometer by NIST, and establishment of a replacement room temperature standard*

```
M G White<sup>1,2,**</sup><sup>1</sup>, K Heuerman<sup>3</sup>, P S Shaw<sup>4</sup>, M S Stephens<sup>2</sup>, N A Tomlin<sup>2</sup>, C Yung<sup>2</sup>, J H Lehman<sup>2</sup>, J Rice<sup>4</sup>, J Rutkowski<sup>3</sup>, C Straatsma<sup>3</sup>, P Pilewskie<sup>3</sup>, E Richard<sup>3</sup> and D Harber<sup>3</sup>
```

- Department of Physics, University of Colorado, Boulder, CO 80309, United States of America
- National Institute of Standards and Technology, Boulder, CO 80305 United States of America
- Laboratory for Atmospheric and Space Physics, Boulder, CO 80303 United States of America
 National Institute of Standards and Technology, Gaithersburg, MD 20899, United States of America

"We present the results of a recent, extensive measurement campaign validating the traceability of the solar irradiance record and Earth radiation budget data. The campaign also established future traceability, thus ensuring confidence in the continuing climatedata record..."

Far-infrared Virtually Imaged Radiometry for (FIRVIR) Climate Metrology

